UNCTAD Regional Workshop 5 – 7 December 2017, Bridgetown, Barbados

"Climate Change Impacts and Adaptation for Coastal Transport Infrastructure in the Caribbean"

Examples of sea level rise adaptation from ports in Japan and Indonesia

By

Miguel Esteban

University of Tokyo, Japan

This expert paper is reproduced by the UNCTAD secretariat in the form and language in which it has been received. The views expressed are those of the author and do not necessarily reflect the views of the UNCTAD.

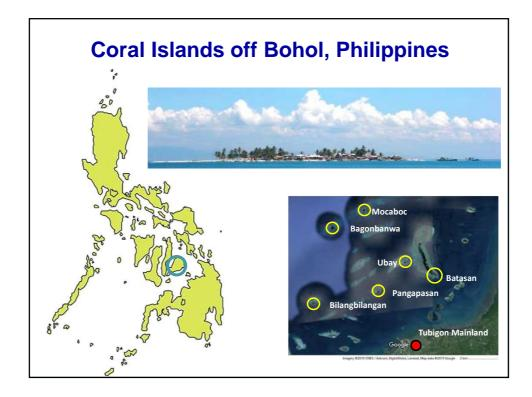


Examples of sea level rise adaptation from ports in Japan and Indonesia

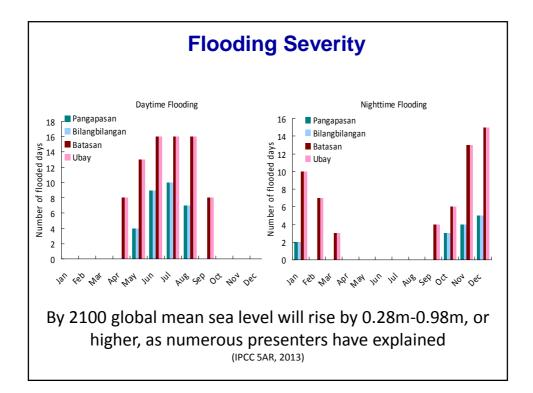
Miguel Esteban Associate Professor, The University of Tokyo (Japan)

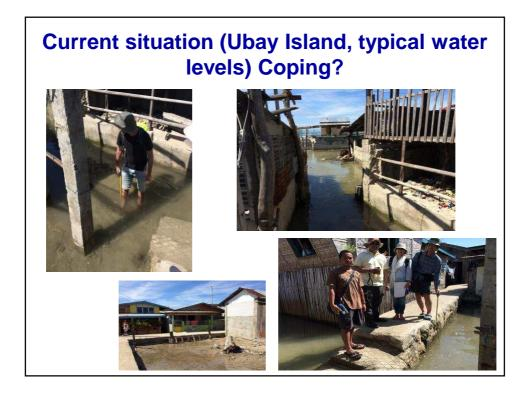







Consequences of ~0.5-1.0m subsidence due to the 2013 Earthquake						
Island	Highest elevation (m)	Area (m ²)	Cross- section (m)	Built environment	Flooding situation	Severity
Batasan	2.28	58,296	47.4	From the start, ground raised using coral stones;	<u>Before earthquake:</u> Flooded during strong typhoons After earthquake: Completely flooded	2
Ubay	2.15	14,638	84.8	houses built up to the sea	during spring tides (e.g. 1 hour daily floods for 1 week around new and full moon)	1
Pangapasan	1.91	20,694	71.1			3
Bilangbilangan	1.99	16,668	100.3	Ground not raised; Has beach, with some areas		4
Mocaboc	2.06	29,674	118.1	lined with seawall; houses built well within grounds	• <u>Before and after earthquake</u> : Houses near waterline occasionally flooded during very high tides (i.e. +2.0m) and typhoons. No perceived changes in flood levels before and after earthquake	5
Bagonbanwa	2.5	60,839	187.4		<u>Before and after earthquake</u> : Not flooded	6

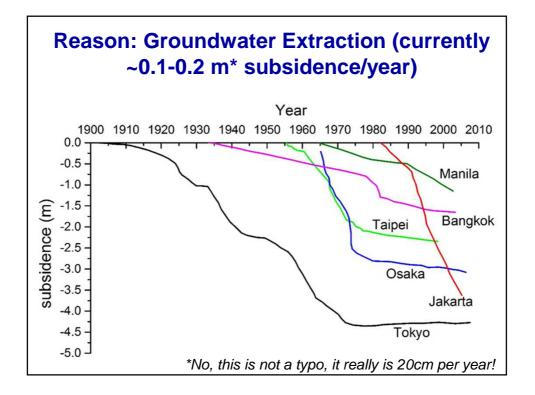


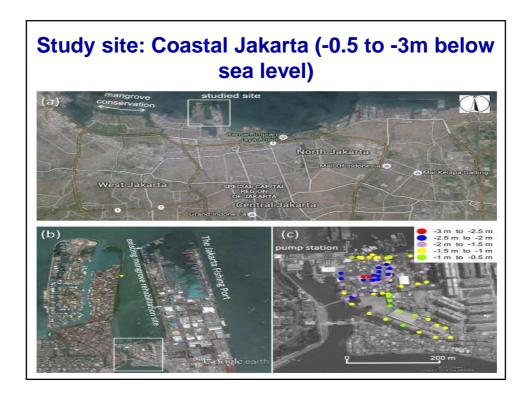


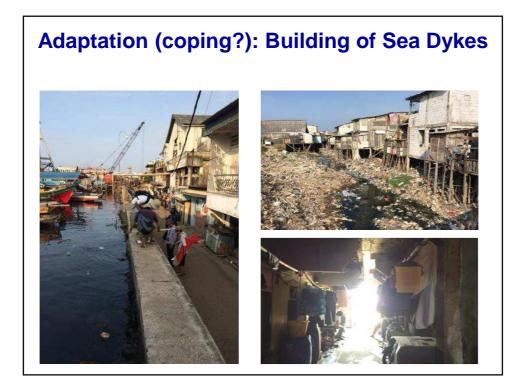












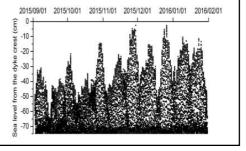
2007 Flooding and Raising of Dyke

Pluit District suffered extensive inundation during a high tide on November 26, 2007

The thin dyke protecting the settlement was raised by about a meter after the 2007 event by the local government

However, sea levels almost reach the top of the dyke on a monthly basis (dike is being raised almost on a yearly basis...)







Sunda Kelapa Port (III)

-Oldest in Jakarta

-52 ha of land area

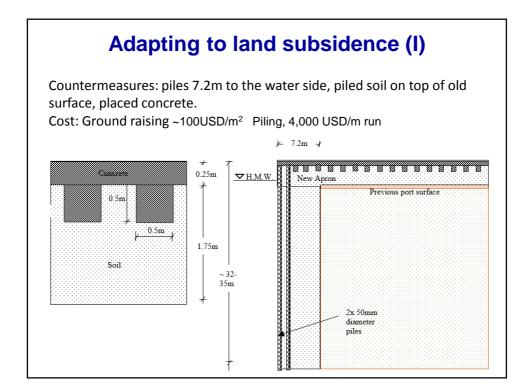
-~7-10cm subsidence per year

-20% of their annual income spent on adaptation


-Section by section the port elevates its wharfs (depending on the year)

-Adaptation measures do not consider earthquakes (Jakarta has low tsunami risk)





Barriers to Adaptation						
-The port believes there is no limit to how far up they can go using the technology they are using						
-If their costs increase they will simply increase tariffs. It is a heritage port, and there are plans to consolidate all passenger transit there						
-The government will ultimately have to pay						
-Might be increated etc)	-Might be increasingly difficult for water to drain to sea (solved through pumps etc)					
Sea Level Rise	Sea Level RiseTechnological LimitsCost-Benefit LimitsFinancial BarriersSocial Conflict Barriers					
+ 0.5m						
+ 0.51 - 1.0m						
+ 1.01 - 2.0m						
+ 2.01 - 4.0m	2.01 - 4.0m					
+ 4.01 - 8.0m						



PPS Nizam Zahman Port (III)

-Founded in 1984, largest fishing port in Indonesia

-52 ha of land area

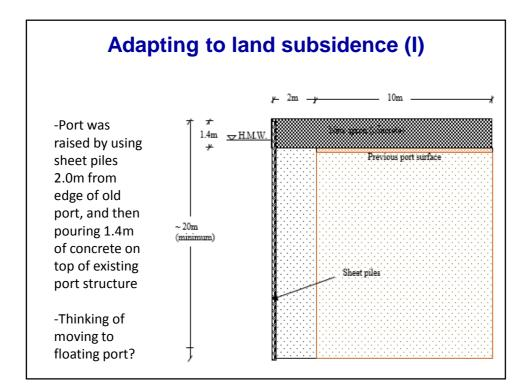
-~7-12cm subsidence per year

-Port was raised in 2002 and then in 2012 (last time by +1.4m)

-Raising is done sequentially, first one part of the port, then the others

-Funding for raising was provided by JICA





echnology they are using However, might be cost-effective to move to a floating port The government will ultimately have to pay (giving multiplier effects to conomy)	Barriers to Adaptation					
The government will ultimately have to pay (giving multiplier effects to conomy)	-The port believes there is no limit to how far up they can go using the technology they are using					
conomy)	-However, might be cost-effective to move to a floating port					
	-The government will ultimately have to pay (giving multiplier effects to economy) -Nearby communities are happy to know that the ports are being raised.					
Sea Level Rise Technological Limits Cost-Benefit Limits Financial Barriers Social Conflict Barriers						
- 0.5m	+ 0.5m					
	+ 0.51 - 1.0m					
- 1.01 - 2.0m	+ 1.01 2.0 m		01			
	+ 1.01 - 2.011					
- 4.01 - 8.0m	+ 2.01 - 2.011		better?			



Muara Angke Port (II)

-Fishing port

-Founded in 1977

-64 ha of land area

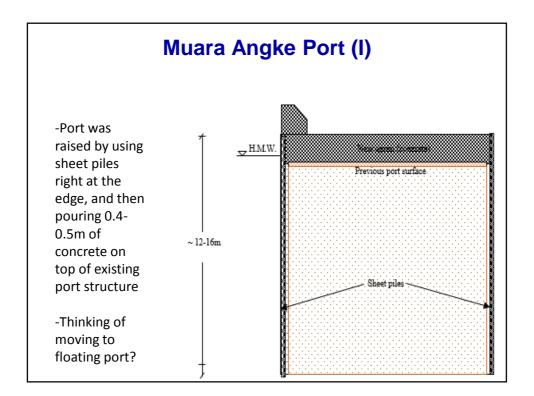
-~7cm subsidence per year (Water Resource Agency of Indonesia)

-Port was raised three times (2006, 2011 and 2014, about 40-50cm each time)

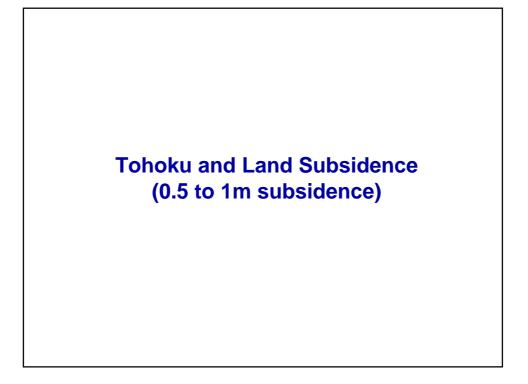
-Breakwaters also being submerged by the subsiding land







Barriers to Adaptation					
-They can only raise port another 2-3 times before they reach limit of sheet piles. Then they have to move to something else (maybe deeper piles), or maybe floating ports (they are already experimenting with this)					
 This will affect the cost of raising the ports (cost-benefit issues), but ultimately the government will have to pay. They noted how fishermen are not happy for ports to be elevated by too much each time, given that it is difficult to access ships. 					
-				ted by too	
-				ted by too Social Conflict Barriers	
much each time	e, given that it is Technological	difficult to acce	ss ships.	Social Conflict	
much each time	e, given that it is Technological	difficult to acce	ss ships.	Social Conflict	
much each time Sea Level Rise + 0.5m	e, given that it is Technological Limits	difficult to acce	ss ships.	Social Conflict	
much each time Sea Level Rise + 0.5m + 0.51 - 1.0m	e, given that it is Technological Limits Sheet piling limit	difficult to acce	ss ships.	Social Conflict	





Ishinomaki Port (II)

-Industrial port

-Approx. 1.0m land subsidence as consequence of 2011 earthquake

-Design considerations are dominated by tsunami hazard in the area

-Earthquake countermeasures are very important (and costly).

-4,000 USD to elevate $1m^2$ of port by one metre



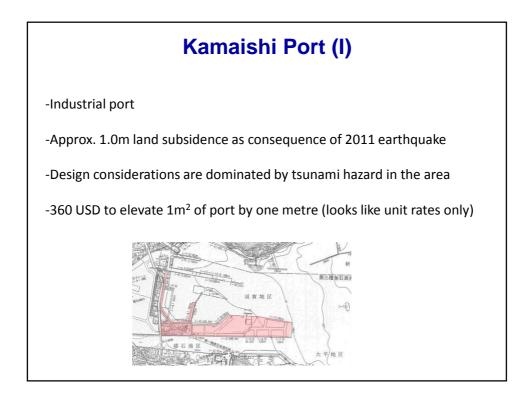
Barriers to Adaptation

-No technological limits, though re-design would be necessary to adapt the design (new piles?) if going above an extra 1m of raise. Raixing ground by another half a metre would be maybe x10 more expensive, and a further metre could be x100 more expensive (earthquake measures)

-No cost-benefit assessments were conducted, but government would ultimately spend the money. However, over 4m would be make no sense from cost-benefit point of view.

-After 4.0m local residents might be happier to retreat

Sea Level Rise	Technological Limits	Cost-Benefit Limits	Financial Barriers	Social Conflict Barriers
+ 0.5m				
+ 0.51 - 1.0m				
+ 1.01 - 2.0m				
+ 2.01 - 4.0m				
+ 4.01 - 8.0m				



Summary of costs so far?					
 -Seems there is some disparity in costs Developing vs developed country Earthquake countermeasures Cost of materials to raise, vs inclusion of piling etc 					
Source Cost/m ² for 1 m raise Notes					
Kamaishi Port	360 USD	Does it include piling?			
Ministry of Land, Infrastructure, Transport and Tourism	80 USD	Unit rates only. Hoshino et al. (2013)			
Ishinomaki Port	4000 USD	Includes piling (for next 1m cost would be x 10!)			
Sunda Kelapa	100 USD (+4000 USD/m run)	4000 USD/m run for piling, 100 USD/m ² for ground elevation			

