UNCTAD National Workshop Jamaica 30 May – 1 June 2017, Kingston, Jamaica

"Climate Change Impacts and Adaptation for Coastal Transport Infrastructure in Caribbean SIDS"

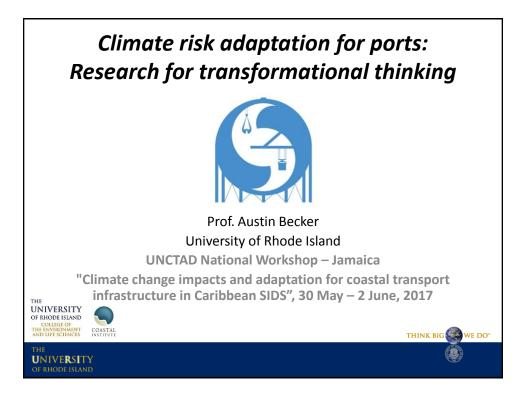
Climate risk adaptation for ports: Research for transformational thinking

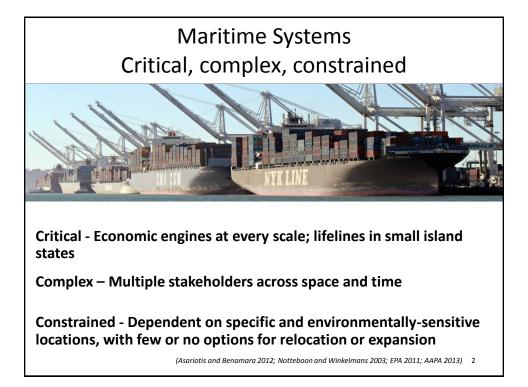
By

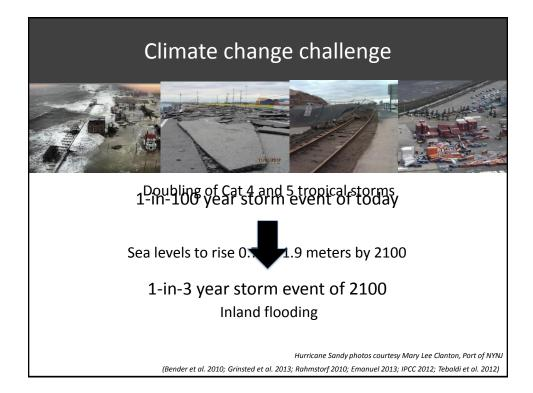
Austin Becker

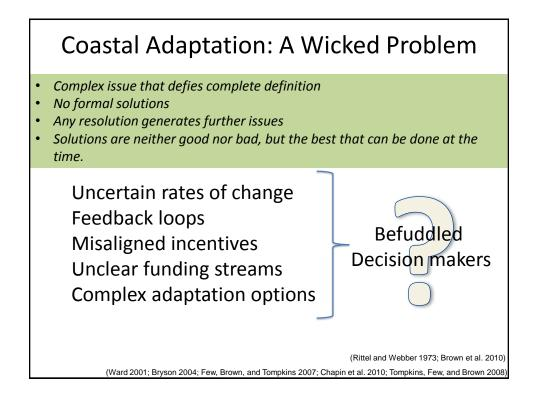
University of Rhode Island, United States

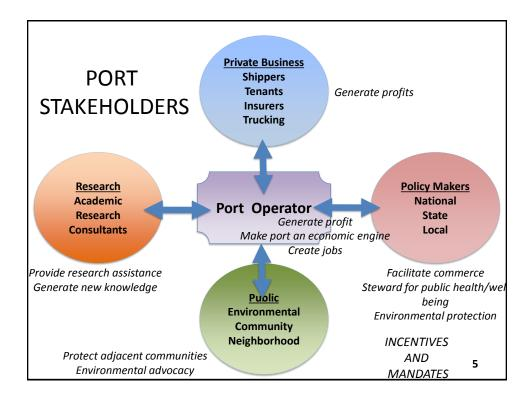
This expert paper is reproduced by the UNCTAD secretariat in the form and language in which it has been received. The views expressed are those of the author and do not necessarily reflect the views of the UNCTAD.

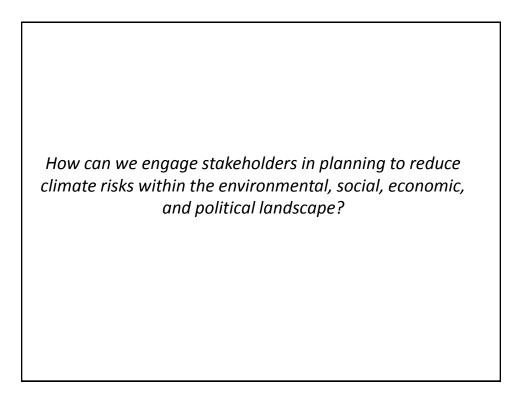




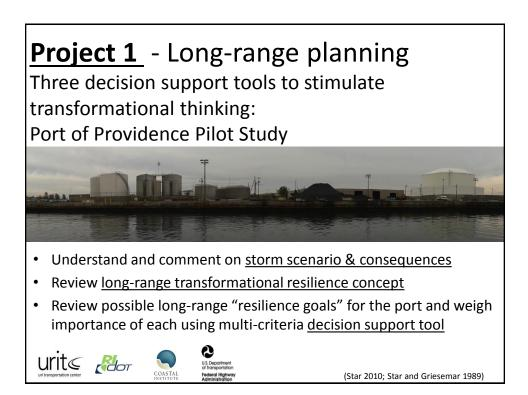


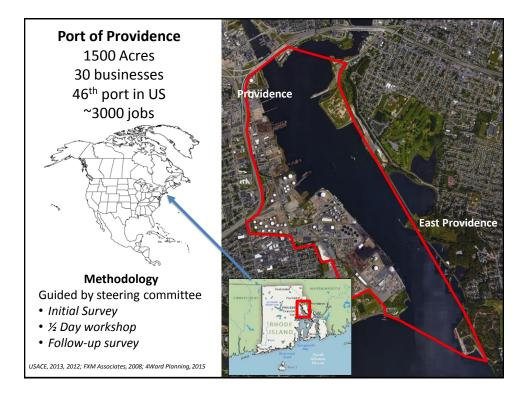














		Private Firms	Local Government
			Providence Emergency
	8-3-15 workshop	Sims Metal Management	Management Agency
		Moran Shipping	City of East Providence Planning
		Providence Working	
		Waterfront Alliance Narragansett	City of Providence Planning*
		Improvement	State Government
			RI Coastal Resources
		McAllister Towing	Management Council*
		Exxon Mobil	RI Statewide Planning
		Shnitzer Steel Industries	CommerceRI*
		Rhode Island Oil Heat	
		Institute Quonset/Davisville	Narragansett Bay Commission
		Development	
		Corporation*	Federal Government
		FM Global	US Maritime Administration*
		National Grid	Federal Highway Administration*
		Hudson Asphalts	US Coast Guard*
		Capital Terminals	US Army Corps of Engineers*
		Motiva	Academia/NGO
			RI Coastal Resources Center/RI
		Northeast Pilots	Sea Grant/GSO*
E		P & W Railroad	Save the Bay
		Property Status 29% 71% Own Lease	




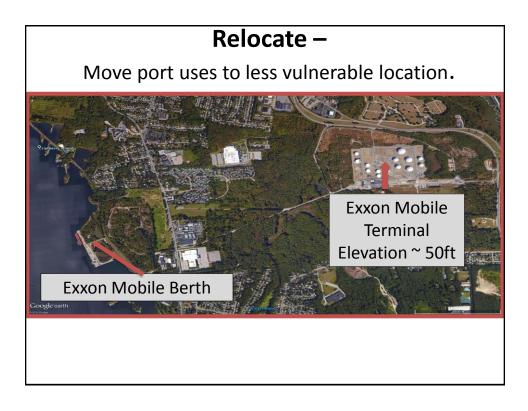


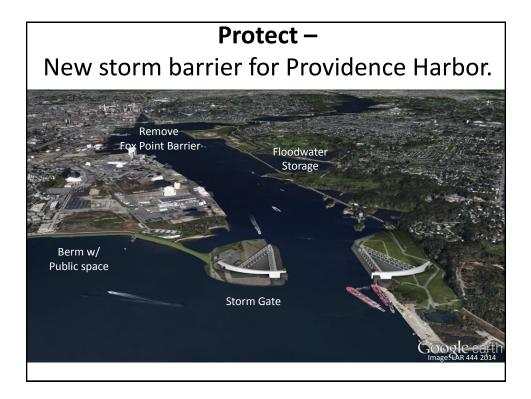
Support Tool 2 – Three transformative resilience planning concepts


Accommodate -

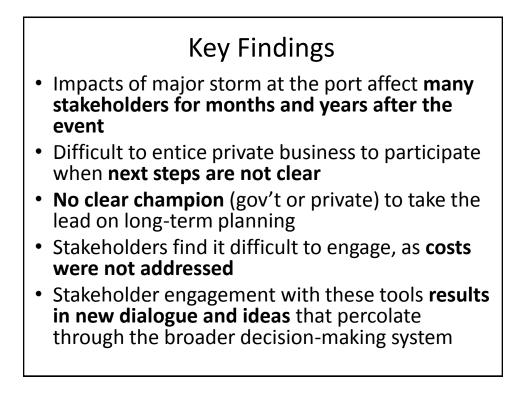
Site-specific improvements to increase resilience



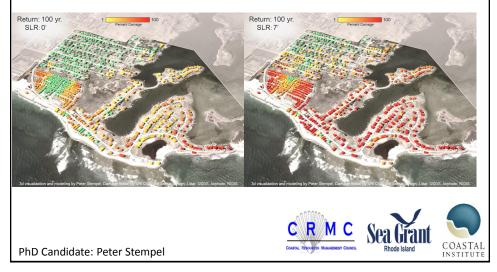


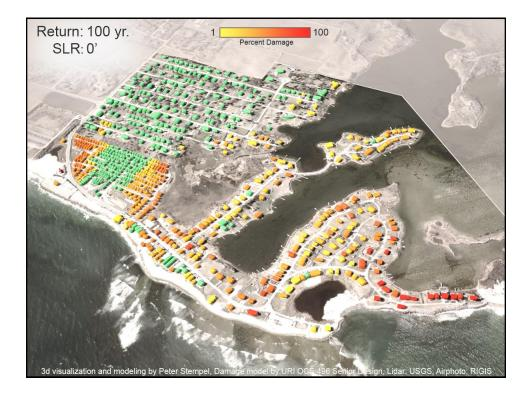


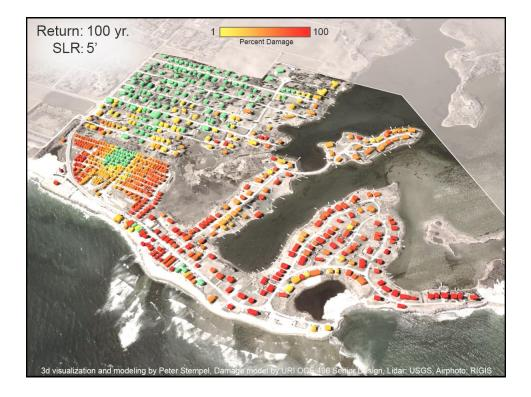


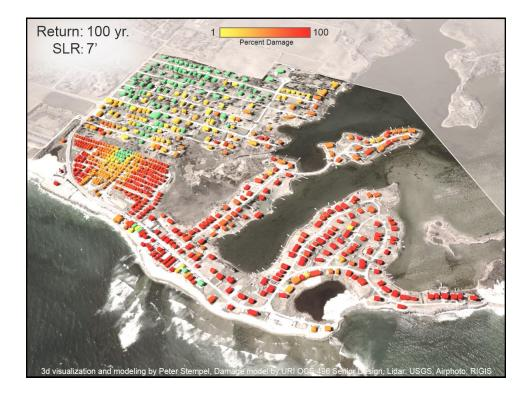


Project 2 Disaster visualizations and the Virtual Disaster Impacts Model





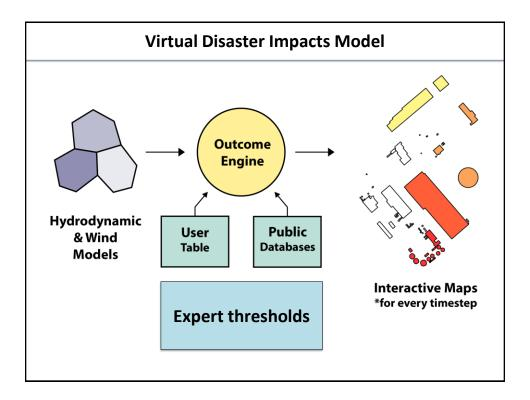












Expert thresholds (pilot)

1. CONCERN:

What is the specific place or item that is of concern (e.g., a generator, storage tank) and where is it located?

2. HAZARD:

What is the event that causes damage or interruption (e.g. surge, wind, wave, flood)?

3. IMPACT:

What impacts are you concerned with? (e.g., generator gets flooded and stops operating, residents evacuate, road becomes impassible).

4. INCREMENT:

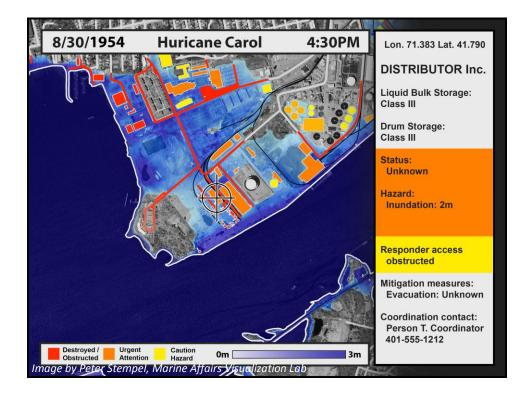
The level(s) at which various impacts occur? This is a specific measurement (e.g., wind speed, water level). Ideally, three increments..

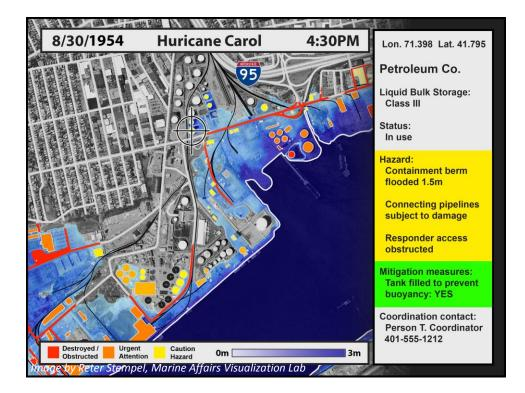
Example:

CONCERN: Wind generator at x location

HAZARD: Extreme wind

IMPACT: Wind generator out of service or destroyed, damage to surrounding structures. INCREMENT: 20 knots, windmill shut down; 50 knots blades damage; 75 knots, severe danger of collapse.





Coastal Adaptation: Resolving the Wicked Problem

- Complex issue that defies complete definition
- No formal solutions
- Any resolution generates further issues
- Solutions are neither good nor bad, but the best that can be done at the time.
- Understand risks
- Think long term
- Engage stakeholders broadly
- Plant seeds for transformational change
- Find consensus

Protect/enhance quality of life for this and future generations

