**UNCTAD Regional Workshop** 5 – 7 December 2017, Bridgetown, Barbados

# "Climate Change Impacts and Adaptation for Coastal Transport Infrastructure in the Caribbean"

# GIS Inventory and Risk Assessment for Critical Coastal Infrastructure Land Use in Caribbean SIDS

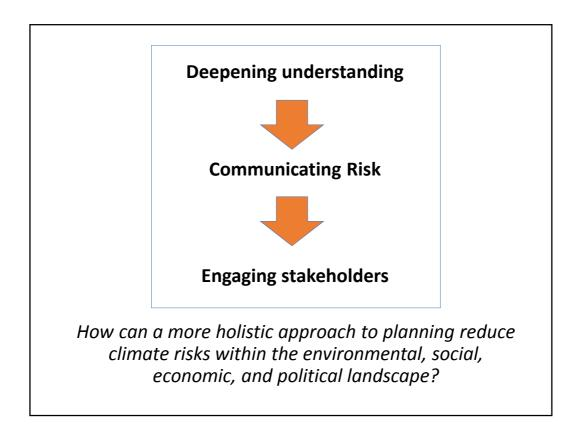
By

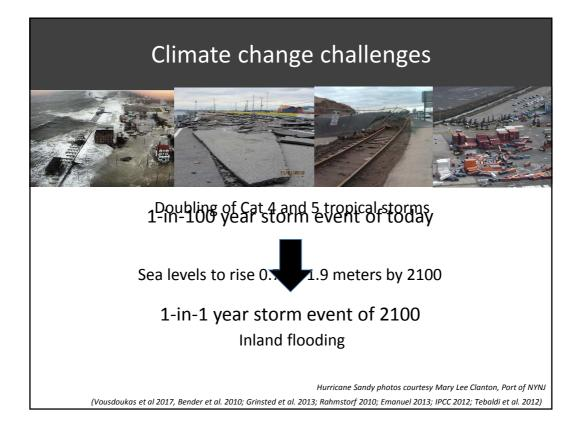
#### Austin Becker and Gerald Bove

University of Rhode Island, USA

This expert paper is reproduced by the UNCTAD secretariat in the form and language in which it has been received. The views expressed are those of the author and do not necessarily reflect the views of the UNCTAD.

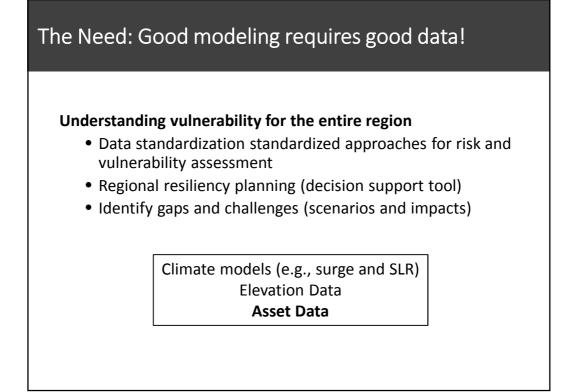






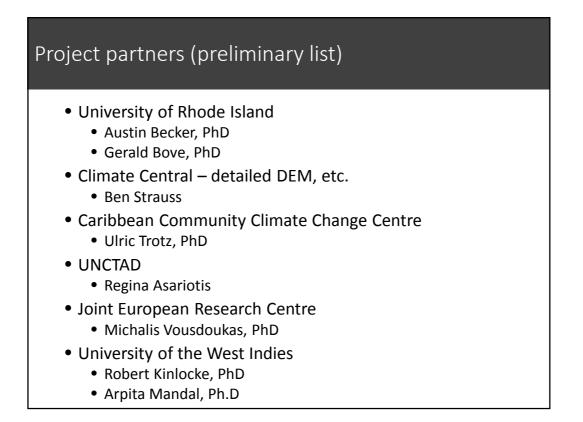






## Project goals

- **1. Regional inventory** of critical coastal infrastructure land use (ports, airports, energy facilities) updated at 5 year intervals and publically available via the web
- 2. Risk assessment for the region and for individual assets and asset classes at national or regional levels



#### Project overview/status

1. Development of Standard Operating Procedures (SOP) initial challenge is the development of SOP

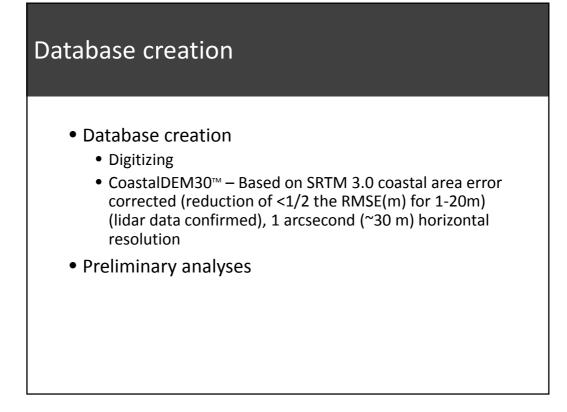
- 2. Database creation
- 3. Preliminary analyses

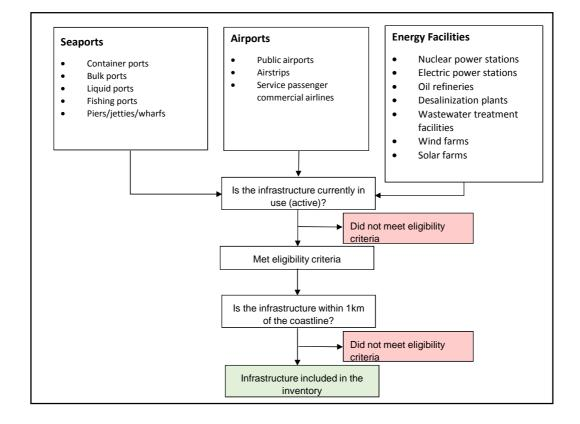
### **Standard Operating Procedures**

Input from regional and national partners will be critical in refining the framework

Features to include in database:

- Airports Active, public airports and airstrips that service passenger commercial airlines (openflights.org airport index, world airport codes)
- Seaports Active container, bulk, liquid, fishing ports, piers/jetties/wharfs (Source: World Port Source and World Port Index)
- Power Plants -- electric power stations, nuclear power stations, oil refineries (desalinization plants, waste water treatment facilities, wind farms, and solar farms)
- Access roads -- leading from critical infrastructure to a major connecting roadway or until 1km in length





### 28 Caribbean States and Territories





Airports: (129) public airports and airstrips that service commercial airlines Seaports: (172) container bulk, liquid fishing ports and piers/jetties/wharfs Energy facilities: power plants and stations (including nuclear), oil refineries, waste water treatment facilities and freshwater treatment plants











Critical Coastal Infrastructure: Jamaica, Norman Manley airport: 0.5 m rise in sea level



Critical Coastal Infrastructure: Jamaica, Norman Manley airport: 1.0 m rise in sea level



Critical Coastal Infrastructure: Jamaica, Norman Manley airport: 2.0 m rise in sea level



Coastal Infrastructure: Barbados, Grantley Adams airport: 0.5 m rise in sea level



Coastal Infrastructure: Barbados, Grantley Adams airport: 2.0 m rise in sea level



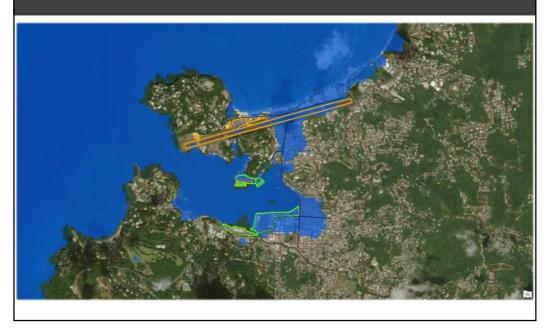
Coastal Infrastructure: St. Lucia, George F.L. Charles airport and Port of Castries: 0.5 m rise in sea level



Coastal Infrastructure: St. Lucia, George F.L. Charles airport and Port of Castries: 1.0 m rise in sea level

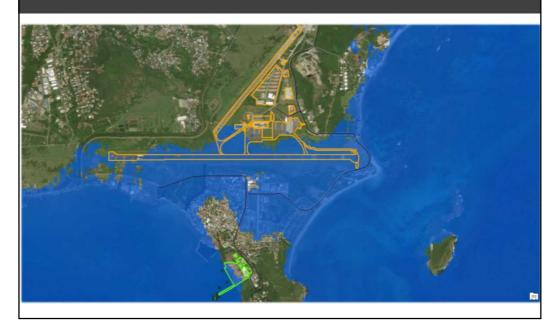


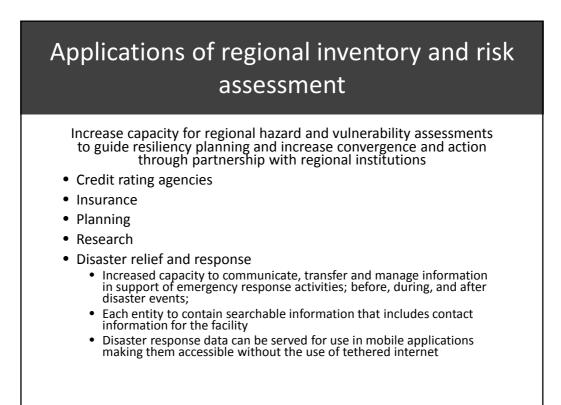
Coastal Infrastructure: St. Lucia, George F.L. Charles airport and Port of Castries: 2.0 m rise in sea level

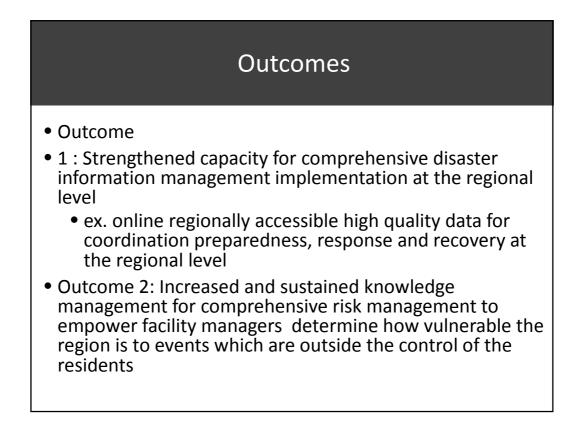




#### Coastal Infrastructure: St. Lucia Hewanorra International: 2.0 m rise in sea level







## Sources of funding (pending)

- Lawrence Foundation (submitted)
- FedEx Foundation (submitted)
- Cruise Industry Charitable Foundation (submitted)
- Energy Foundation (in prep)
- Rockefeller Brothers Fund (in prep)
- Gordon and Betty Moore Foundation (in prep)
- Packard Foundation (in prep)

#### Marine Affairs Coastal Resilience Lab (MACRL) VISION The MACRL vision is a world in which science informs coastal resilience decisions for the benefit of society. MISSION The MACRL mission is to create knowledge and provide services that help decision makers be proactive in building coastal resilience to natural hazards. We do this by: • Deliberately assembling and leveraging a diverse, "no boundaries thinking," team that connects disciplines and professional expertise; • Developing tools and methods to understand and communicate the impacts of climate change on coastal infrastructure and environments; Creating an interconnected group of students and professionals that exists inside and outside of the bounds of the URI Marine Affairs program; • Supporting creative and rigorous approaches to problem solving through graduate and undergraduate education.



